### QUEEN ELIZABETH MEMORIAL GARDENS MANAGEMENT PLAN 2023 – 2028











### FOREWORD

The Newark and Sherwood District has some superb green spaces that everyone can be proud of and be part of. They are places where people can relax, enjoy nature, play or take part in cultural and historic activities and recreation. They are essential for the health and well-being of our residents, and they are vibrant spaces for our communities to thrive. They have never played such a vital role which has been highlighted during the COVID-19 pandemic. In Newark, we wanted to respond to the impact of a change of use from a proposed car parking extension to the new forward thinking green space you see created now, in a bold and ambitious way, listening to a Public Consultation led from a campaign against the proposed development. We want to use this as an opportunity to stimulate a strong and robust green recovery that accelerates our ambitions related to our Greening agenda and Climate Emergency. The ambition within the Greener Framework includes the shaping of a Green Infrastructure strategy that includes key priorities for our green spaces for health and wellbeing, regeneration, climate change and nature recovery. Newark and Sherwood District Council considers the Green Flag Award process as a key step towards positively recognising the development of our green spaces within this strategic framework in partnership with our communities. It provides a vision, clear objectives and priorities for how the Council and its partners would like to see green spaces managed for future years.

This plan is not only the commitment from the Council to improve our green spaces but is an important recognition of the support and commitment of the friends of parks, community groups, local clubs, third sector and partners who share our visions and work with us to respond to our green agenda. We strive to add to our 4 Green Flag Parks managed by Newark and Sherwood District Council.



1. INTRODUCTION	40
Background	40
Scope and Purpose of plan	41
Site Location and Extent	42
Site Ownership	42
Development Of Queen Elizabeth Memorial Gardens	43
Planning and Strategic Context	46
2. A Welcoming Place	48
Access and Infrastructure	48
3. HEALTHY, SAFE AND SECURE	50
Safe Site	50
Safe Facilities	50
NSDC General Safety Policy	50
Queen Elizabeth Memorial Gardens Health & Safety Policy	51
4. CLEAN AND WELL MAINTAINED	
<ol> <li>5. ENVIRONMENTAL MANAGEMENT</li> </ol>	57
5. ENVIRONMENTAL MANAGEMENT	57
5. ENVIRONMENTAL MANAGEMENT	57
5. ENVIRONMENTAL MANAGEMENT	57 57 57
5. ENVIRONMENTAL MANAGEMENT	57 57 57 <b>57</b>
<ul> <li>5. ENVIRONMENTAL MANAGEMENT</li></ul>	57 57 <b>5</b> 7 <b>58</b> <b>58</b>
<ul> <li>5. ENVIRONMENTAL MANAGEMENT</li> <li>Resilience by Design</li> <li>Pesticides and Herbicides</li> <li>Waste</li> <li>G. BIODIVERSITY</li> <li>Providing a home for invertebrates</li> </ul>	57 57 <b>57</b> <b>58</b> 58
<ul> <li>5. ENVIRONMENTAL MANAGEMENT</li> <li>Resilience by Design</li> <li>Pesticides and Herbicides</li> <li>Waste</li> <li>G. BIODIVERSITY</li> <li>Providing a home for invertebrates</li> <li>Other animals</li> </ul>	57 57 57 58 58 58 58 58 
<ul> <li>5. ENVIRONMENTAL MANAGEMENT</li> <li>Resilience by Design</li> <li>Pesticides and Herbicides</li> <li>Waste</li> <li>G. BIODIVERSITY</li> <li>Providing a home for invertebrates</li> <li>Other animals</li> <li>7. MARKETING AND COMMUNICATION</li> </ul>	57 57 57 58 58 58 58 58 58 
<ul> <li>5. ENVIRONMENTAL MANAGEMENT</li> <li>Resilience by Design</li> <li>Pesticides and Herbicides</li> <li>Waste</li> <li>6. BIODIVERSITY</li> <li>Providing a home for invertebrates</li> <li>Other animals</li> <li>7. MARKETING AND COMMUNICATION</li> <li>8. COMMUNITY INVOLVEMENT</li> </ul>	57 57 57 58 58 58 58 
<ul> <li>5. ENVIRONMENTAL MANAGEMENT</li></ul>	
<ul> <li>5. ENVIRONMENTAL MANAGEMENT</li></ul>	

### Contents

Management	
Staffing	
Finances	
OPPORTUNITIES	
Management Aims and Objectives	40
IMPLEMENTATION AND MONITORING	41
Monitoring	41
Action Plan	42
10. Appendix: Species List	
Trees	44
Tree and Shrub Species	44
Grass Maintenance	46

### **1. INTRODUCTION**

#### Background

The Queen Elizabeth Memorial Gardens covers an area of 0.4 hectares in a Town Centre urban position. Newark is a traditional market town that benefits from an excellent location, situated between the cities of Nottingham and Lincoln. The town is full of character with its bustling traditional cobbled market square and ruins of Newark castle that date back to 1123. This newly created Park is only a stone's throw from the Historic Market Square home of the Royal Market. It is located in a conservation zone alongside a former grade two listed Municipal Building which has recently been converted to apartments which continues that this open space is surrounded by many residents and business. The park was opened in 2023 and is owned and managed by Newark and Sherwood District Council who purchased the land in 2022. In the most recent past Nottinghamshire County Council run the Grade Two Municipal building and its garden which partly served as the Towns Registry Office. The Park is also neighboured on the opposite side by the Towns Library and further established open space. Over the last year Newark and Sherwood District Council have invested large capital investment into the open space to purchase the land and create a wilding space following a public consultation.

In order to ensure that the park continues to be managed in a way which encourages visitors, involves the local community and protects and supports its wildlife this 10-year management plan, covering the period 2023 to 2033, has been developed.

#### Scope and Purpose of plan

The Management Plan is being prepared in response to a desire by Newark and Sherwood District Council to continue to develop the use of this newly created open space and to enhance the quality of the landscape and habitats it contains. The plan takes into account global environmental issues and the changing landscape that we live in. Managing the park well for both people and nature helps the district council push forwards with our ambitious programme of *greening* the district.

The Management plan is a 'working document' that brings together all the information relating to Queen Elizabeth Memorial Gardens and will be updated, revised and annually reviewed.

The purpose of the management plan is to:

- Continually raise the standard of the park
- Ensure the site's historic, social, recreational, ecological and economic context is properly appreciated and maximised
- Ensure clear management objectives and standards are laid down
- Ensure the park is welcoming, safe, clean and well maintained for visitors
- Ensure the parks landscape, habitats and feature are managed to help with biodiversity loss
- Ensure the parks trees are protected and managed to help with climate change and biodiversity and that new trees are planted
- Promote interest in the park and encourage community involvement
- Provide a maintenance schedule and Identify future capital and revenue expenditure requirements and opportunities
- Assist with Green Flag Award accreditation and accessing external funding towards further improvements
- Ensure that maintenance standards are kept as high as possible and that horticultural and conservation excellence is demonstrated

The plan is intended for use by landscape and parks managers, our directly employed green maintenance service team, the park ranger team, the Friends of the Gardens and any other voluntary groups who may wish to become involved in the management of Newark Community Park.

The plan is intended to be a readable, easily understood working document which can and should be used on a daily basis by those involved as custodians of the space.

The plan has been prepared to cover a five-year time scale from 2023 to 2028, with an annual review and evaluation of progress being undertaken at the end of each year.

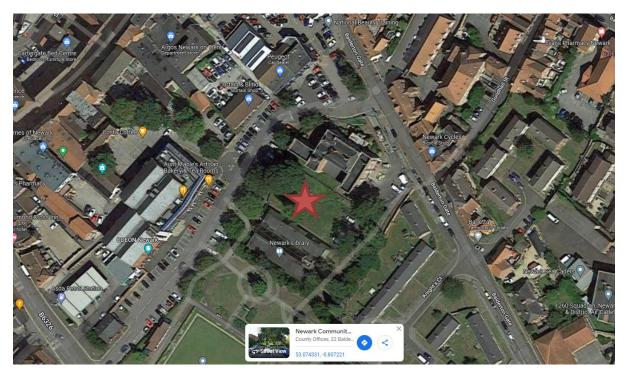
We acknowledge that we cannot deliver all of the elements of the plan alone or all at once. We will continue to play a key role in strengthening our partnerships with park volunteers, nature organisations, local residents and land management partnerships. We aim to lead, inspire and invite others to join us in the care of the Park.

#### Site Location and Extent

Newark Community Park is situated in the centre of Newark being located to the south of our District in the County of Nottinghamshire (Plan 1 – Site Context Plan).

The park covers an area of 0.4 hectares and is situated alongside the established Beaumond Gardens which is a traditional Town pleasure gardens with Bowling Green and Seating. Established Hedges borders the garden with mature shrubs and Trees with annual planting schemes.

All areas are open to the public with designated paths and routes created to encourage the viewing of the wilding planting schemes. Once the planting matures the public will not be able to easily access some areas of the plantation to keep it relatively undisturbed. Public orders have been created such as Dogs on Leads and the locking of the gates at night to deter Anti-Social Behaviour.



#### Site Ownership

The land comprising Newark Community Park comes under the freehold of Newark and Sherwood District Council which was purchased in 2022

#### **Development Of Queen Elizabeth Memorial Gardens**

The site was developed in 2022 on an area which due to neighbouring development contained land-locked parking bays and low maintenance green space. Working with local community groups we have transformed the space into a tranquil area which can be enjoyed by all.



Site before transformation



#### Entrances:

#### Pedestrian access

3 Public Entry Points into the Park. All consisting of smooth hard surface suitable for all users. Entrance gateways comprises main park information sign; park closing times sign; out of hours contact sign,

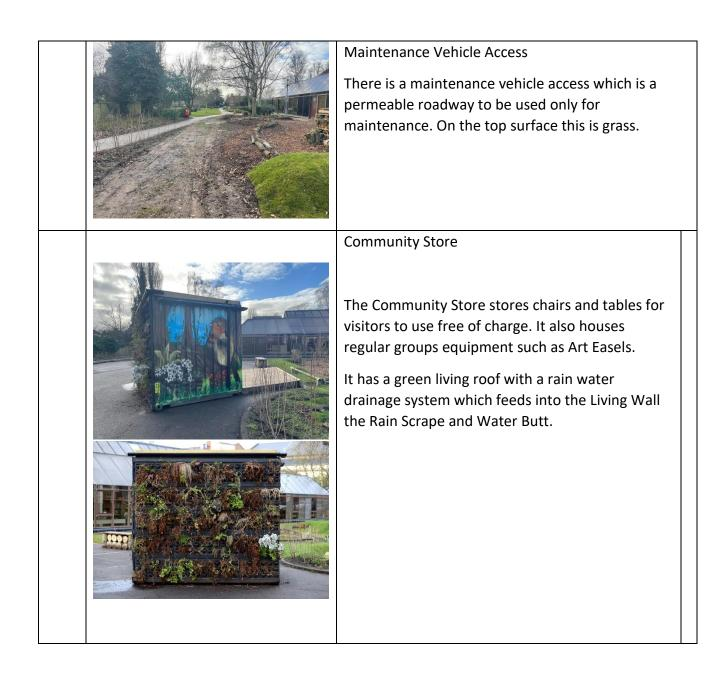
Gates are opened and closed at Dawn and Dusk




The signs will be installed in March 2023

We have developed a new Wildlife Area way marker logo that is being installed across all district council parks and green spaces including Queen Elizabeth Memorial Gardens. It helps to show why areas are being left to look wilder and more natural and where we are no longer using herbicides including glyphosate for weed control.







Rain Water Scrape

We want to make the most of rain for the Wildlife we hope to attract.

The rain garden is a shallow area of ground made from dip which receives run-off from the community store roof. It is planted with plants that can stand waterlogging for up to 48 hours at a time. More drought-tolerant plants are used towards the edges. Rain water fills the depression and then drains away. The roof downpipe goes into the dip. We have linked this with a water butt and living wall to utilise the water.

Interpretation boards have been added to inform visitor about the park's woodlands, the species they support and the management work that takes place within them.

#### **Planning and Strategic Context**

The management and development of Queen Elizabeth Memorial Gardens is supported by, and links with, the policies, aims and objectives contained in a number of national, regional and local plans and strategies. These include:

- The Government's National Planning Policy Framework <u>https://assets.publishing.service.gov.uk/government/uploads/system/uploads/attac</u> <u>hment\_data/file/1005759/NPPF\_July\_2021.pdf</u>
- Newark and Sherwood Local Development Framework <u>https://www.newark-sherwooddc.gov.uk/ldf/</u>
- National Planning Guidance on enhancing and conserving the historic environment <u>Historic environment - GOV.UK (www.gov.uk)</u>
- The Government's Environment Plan <u>25-year-environment-plan.pdf</u> (publishing.service.gov.uk)
- Natural England's Nature Recovery Action Plan 2020/21 <u>https://assets.publishing.service.gov.uk/government/uploads/system/uploads/attac</u> <u>hment\_data/file/906289/natural-england-action-plan-2020-21.pdf</u>

- Nottinghamshire's Health and wellbeing strategy <u>https://www.nottinghamshire.gov.uk/care/health-and-wellbeing/health-and-wellbeing-board/health-and-wellbeing-strategy</u>
- Local Biodiversity Action Plan for Nottinghamshire <a href="https://nottsbag.org.uk/lbap/">https://nottsbag.org.uk/lbap/</a>
- Newark and Sherwood Open Space Assessment and Strategy (<u>Open Space Strategy</u> | <u>Newark & Sherwood District Council (newark-sherwooddc.gov.uk</u>))
- Newark and Sherwood Community Plan 2019 to 2023 http://webcms/councilpriorities/
- The Newark and Sherwood Tree Strategy (under consultation) <u>http://webcms/planning/treesandnatureconservation/</u>

### 2. A Welcoming Place

#### **Access and Infrastructure**

Historically, Newark became a prominent town on the UK map by the time of the Civil Wars because of its prominent geographic position. Located halfway between London and York, on the Great North Road, and being a safe point to cross the River Trent, it made the ideal stronghold. Today, Sconce & Devon Park and Newark with its excellent rail and road connections make it the perfect place to explore on either a day trip or longer visit.

By car, Newark is well located next to the A1, M1, A46 and A17 with the following towns and cities less than a two-hour drive away:

- 30-40 minutes from Lincoln, Nottingham and Doncaster
- 1 hour from Derby, Leicester and Sheffield
- 1 ½ hours from Birmingham, Bradford, Coventry, Leeds, Hull and York.

By Rail, Newark has excellent rail links with two train stations serving the town, both just a short walk to the town centre and approximately 15 minutes' walk from each other. LNER – East coast mainline which runs between London & Edinburgh and the East Midlands Railway between Lincoln & Nottingham.

By Bus, Main bus terminus is situated in the centre of the Town with routes to all main surrounding cities, towns and villages. A bus stop is located either end of the park on Farndon Road and Valley Prospect.

The park is easily accessible by public transport from the surrounding areas. There is cycle parking provision and accessible by cycle routes which are connected to The Sustrans National Cycle Route No. 64.

The main vehicular and pedestrian entrance to the park is situated off London Road Car Park in Newark and marked by prominent timber entrance signs and Public Car Park signs. Two gates allow the park to be closed from dawn to dusk.

Within the park there is a main surfaced pathway that joins existing public footpaths up to the Park. Public roadways into the London road car park allows cars to reach the park and footpaths allow for wheelchair and bicycle access to many parts of the open space. There is no public vehicle access into the park but there is a permeable weight limited naturalised maintaince vehicle access point for Park Maintenance.

Car parking for the site is catered for by a 156-space tarmac surfaced car park with the following provision.

- Disabled parking spaces: 12
- 8 x Fast charging points for electric cars
- Charging hours 8am to 11.59pm, Monday to Sunday
- No height restriction
- Park Mark Safer Parking Accredited
- Disabled Parking Accredited
- Disabled parking free for 3 hrs when displaying a valid blue badge

Pay by coins, chip and pin, contactless and 'Pay by Phone' online, by app and over the phone

### **3. HEALTHY, SAFE AND SECURE**

#### Safe Site

Signage is located throughout the park and at entrances to the park and the gates will be locked between dusk and dawn.

As this is a new site we have now records of any antisocial behaviour, but we will be monitoring the site and instigating control measures if needed. The surrounding area is covered by CCTV and a busy nigh life economy (the Odeon Cinema is opposite) should help to discourage any ASB.

#### **Safe Facilities**

The site will be routinely litter picked and maintained by our Street Scene Team and any defects reported for repair.

When equipment is booked out for use a member of council staff will set it out and put it away checking for any defects.

A risk assessment for the site is attached.

#### **NSDC General Safety Policy**

As a District Council owned and managed site Queen Elizabeth Memorial Gardens is covered by the District Council's general Health & Safety Policy. This Policy contains a general statement which says: 'Newark & Sherwood District Council regards health & safety as a matter of prime importance and will at all times ensure, so far as reasonably practicable, the health, safety and welfare of all employees. The Council shall also ensure so far as reasonably practicable that activities of the Authority do not in any way cause detriment to the general public, contractors and other non-employees.'

The Council, through it's elected members, has responsibilities for:

- a) the health, safety and welfare of the Authority's employees; and
- b) the conduct of the Authority's undertakings to ensure the health, safety and welfare of the public and other persons who may be affected by our work.

To meet these responsibilities the Council shall ensure:

- a) that there is an effective overall policy for the health, safety and welfare of all employees and appropriate resources are available to meet the requirements within the Authority;
- b) that any necessary changes are made to the Health & Safety Policy arising from annual reviews and any other variations and circumstances;

Page 50

- a. that the general public are made aware of any situations that may arise which may affect their health, safety or welfare and take such steps to eliminate such situations;
- b. that the Authority's activities do not detrimentally affect the health, safety or welfare of the general public and/or other persons e.g. Contractors; and
- c. that the Council shall review the implementation of Health & Safety Policy annually and make such recommendations as are necessary.

#### **Queen Elizabeth Memorial Gardens Health & Safety Policy**

The nature and use of the Queen Elizabeth Memorial Gardens, and the operations which are carried out in the Park, present a variety of health & safety risks. These relate to both supervised and controlled activities and to the unsupervised use of the site by the general public.

District Council employees working in the Park have a responsibility to take all reasonable precautions for their own health & safety and for that of others who may be affected by their actions, including the general public. Such precautions include making themselves familiar with, and conforming to, all applicable safety rules; correctly using safety equipment; following instructions and advice regarding the use of substances; and reporting to their Supervisor all accidents, damage, hazards, violent incidents and/or shortcomings in the Council's health & safety arrangements.

Members of public using the Park are afforded protection by both the Health & Safety at Work Act (1974) and the Occupiers Liability Act (1957, revised 1984). These acts mean that visitors (including to a lesser extent trespassers) can expect to be reasonably safe when using the site.

#### **Risk Assessments**

Risk assessment is considered to be the foundation of the Council's Health, Safety and Risk Management programme. Risk assessment allows for the identification and control of true risks.

Hazards and risks associated with Queen Elizabeth Memorial Gardens by employees, contractors and the general public have been identified and evaluated. An example of one of these Risk Assessment sheets is included in the Appendix. These are reviewed and amended as necessary by the Development Manager and/or Street Scene Manager on a regular basis, following an accident, if there is a significant change in the activity and when a new employee starts.

#### Accident and Violent Incident Reporting

The District Council Environmental Services Staff and any other employees are required to report to their direct line manager all accidents and violent incidents, whether or not they result in personal injury.

Page 51

The line manager shall ensure that an adequate investigation is carried out and that suitable details and an accident or violent incident report form are sent to the Council's Safety & Security Manager as soon as possible.

#### **First Aid**

The Environmental Service Staff are provided with suitable and appropriate first aid equipment and will have up-to-date training in first aid. The Parks & Amenities Manager shall ensure that used first aid equipment is replenished and training for staff is provided to ensure that adequate first aid cover is maintained at all times. The Countryside Ranger shall keep records of all first aid administered.

Major events held within the Park will have additional first aid cover supplied by St John's Ambulance or Newark Community First Aid staff.

#### Training

Training is essential to ensure staff acquire the necessary skills, knowledge and attitudes to make them competent and therefore remove or reduce risk. The Environmental Services Staff have regular Tool Box Talks and we hold a Training Matrix to regularly review and book courses as they are identified by need.

#### **Hazardous Substances**

All substances hazardous to health used within the Park have been suitably assessed under the Control of Substances Hazardous to Health (COSHH) regulations. Where possible nonhazardous or less hazardous substances are used.

Pesticide use in the park is minimised, with the majority of weed control being carried out physically. Residual herbicide use has been phased out, however Glyphosate-based herbicides are used for some spring/summer weed control in less sensitive parts of the site. All pesticide use is in line with the Parks Section Pesticide Policy and Management Plan objectives.

#### **Personal Protective Equipment and Clothing**

Suitable personal protective clothing (PPC) and personal protective equipment (PPE) has been supplied to the Environmental Services staff. This comprises suitable clothing for the requirements of the job and communication equipment (mobile phone and radio) to allow him to keep in contact when working alone (see also 2.15).

District Council grounds maintenance staff are also supplied with suitable PPE and PPC and are required to make use of them.

#### Contractors

Only suitable, competent and appropriately qualified contractors shall be engaged to work in the Park.

Where a contractor is engaged by the Community Facilities Section then all reasonable steps will be taken to engage a competent contractor, the contractor being required to provide adequate evidence to demonstrate their suitability and competence, including:

- a current health & safety policy;
- relevant risk assessments;
- o details of relevant employee training; and
- o details of similar work undertaken.

Prior to a contractor starting work then work method statements should be agreed and during their work monitoring should take place to ensure safe working methods are followed. Where hazardous substances are used the contractor shall be required to produce a suitable COSHH assessment.

Contractors engaged by the Council's Technical Services section will be engaged under their procedures and where the works fall within the Construction (Design and Maintenance) Regulations 1994 then they shall conform to the Council's 'Policy for Implementation of the Construction (design and Management) Regulations 1994'.

#### **Infectious Diseases**

Work within the park may involve contact with, and handling of, hypodermic needles or sharps and in such cases the Council's code of practise for the safe handling of hypodermic needles shall be followed. The Countryside Ranger and District Council grounds maintenance staff have received appropriate training in the handling and disposal of sharps and are supplied with sharps bins.

#### Noise

Suitable and appropriate measures, in accordance with the Noise at Work Regulations 1989 and codes of practise shall be taken to protect the hearing of all employees working in, and members of the public using, the Park.

Ear defenders are worn by the Countryside Ranger and District Council grounds maintenance staff during certain operations, such as strimming, in line with the above legislation and guidelines.

#### **Manual Handling**

All manual handling with a significant risk of injury undertaken by all staff shall be assessed in accordance with the Manual Handling Regulations 1992. This has been done using the Council's manual handling assessment pro-forma.

## 4. CLEAN AND WELL MAINTAINED

### The landscape maintenance responsibility lies with the in-house Street Scene Team who carry out regular patrols and inspections.

Works undertaken by council staff includes:

- Grass cutting to amenity short grass maintenance areas these are cut by the street scene ground's maintenance team using pedestrian cut and collect machines to a performance specification with approximately 18 cuts per year being undertaken. The maximum allowable height of growth is 50mm and the grass is cut to 20-25mm with the arisings being collected
- Hedge trimming the Beech Hedge the Car Park Frontage is cut by the street scene ground's maintenance team twice per annum. All hedge trimming is undertaken outside of the bird breeding season (March to August) and all pruning's are recycled.

The Mixed Native Hedge at the rear of the park is cut once per annum following the same method.

- Litter clearance this is carried out by the Street Scene Team once a day with assistance from the park volunteers.
- Graffiti removal this is carried as soon as possible after being identified, either by use of hand-wipes and spray or by bringing in the street scene specialist unit
- Fly tipping removed immediately by the street scene team.
- Shrub pruning some areas of shrubs are pruned to prevent them encroaching onto roads and paths this is undertaken both by the park ranger, volunteers and ground team. All trimmings are recycled.
- Weed clearance the small areas of weeding are undertaken by the volunteers and street scene team. No herbicides will be used on the park for weeds control A more natural approach is being taken within the country park with areas of wildflowers and longer grass identified by new 'Wildlife Area' signage
- Repairs to fences, seats, benches, bridges etc. the Street Scene Team carries out repairs to this type of park facility
- Tree works minor tree works are undertaken by the street scene team with larger tree work requiring ropes and harnesses etc is undertaken by the council approved tree contractors. All deadwood is kept on site and contributes habitat maintenance projects
- Habitat management and maintenance many operations, e.g., trimming of heather and work to the park's wetland habitats, are carried out by the park ranger and volunteer team

#### Works undertaken by Environmental Services Staff Include:

- Litter Collection and Bin Emptying
- Daily (Mon Sun)
- B/H included
- Amenity Grass 3-week cycle from 1st March -31st October
- (subject to seasonal variations)
- o Shrub Bed Maintenance
- Summer Prune as required Formative Pruning
- o Winter Prune
- Annual Mulching/Edging
- Hedge Maintenance
- Native Mixed Species Hedge 1 x a year Winter Prune
- Copper Beech Hedge 2 x a year. October and February
- Leaf Clearance: As Required On Footpaths Only. Leaves form a natural mulch that helps suppress weeds and fertilizes the soil as it breaks down. This reduces the spend on mulch and fertilizer. Retaining the leaves provides vital wildlife habitat.

#### Works undertaken by volunteers include:

- Friends of the park volunteers and other volunteer groups assist the park maintenance team with a variety of tasks including litter clearance, planting, general maintenance.
- Local residents undertake volunteer litter picking in the park and surrounding area

The table below shows what tasks are carried out by the park ranger and volunteers

Task	Street Scene Team	Volunteers
Litter picking	✓	✓
Tree Works	V	Х
Path maintenance	V	V
Grass Cutting	V	Х
Meadow Management	V	$\checkmark$
Site furniture installation	V	$\checkmark$
Events stewarding	V	$\checkmark$
Tree, bulb and seed planting	V	$\checkmark$
Stream/watercourse care	V	✓

### **5. ENVIRONMENTAL MANAGEMENT**

#### **Resilience by Design**

The site has been deigned to be as environmentally friendly as possible. Rain water harvesting from the community store will be used to water plants on site and this system will be complemented by the rainwater scrape which will provide a run off for the system when full.

The community store have been equipped with a It has a green living roof with a rain water drainage system which feeds into the Living Wall. The roof has been planted with a robust species mix.

#### **Pesticides and Herbicides**

The use of chemicals in the gardens is Zero. Weeds are controlled using weed suppressant techniques such as mulching and the use of recycled woodchip from the Parks and Open Spaces. Its processed and mulched down at our Depot.

Hard surfaces Are controlled by Mechanical Brushing/Hand Brushing and the use of Hand Tools.

#### Waste

The site has been equipped with womeries for community use and we hope to be able to work with neighbouring businesses to ensure they are well used.



### 6. **BIODIVERSITY**

#### Providing a home for invertebrates

The site has been planted with wildflower meadow areas as shown on the plan below.

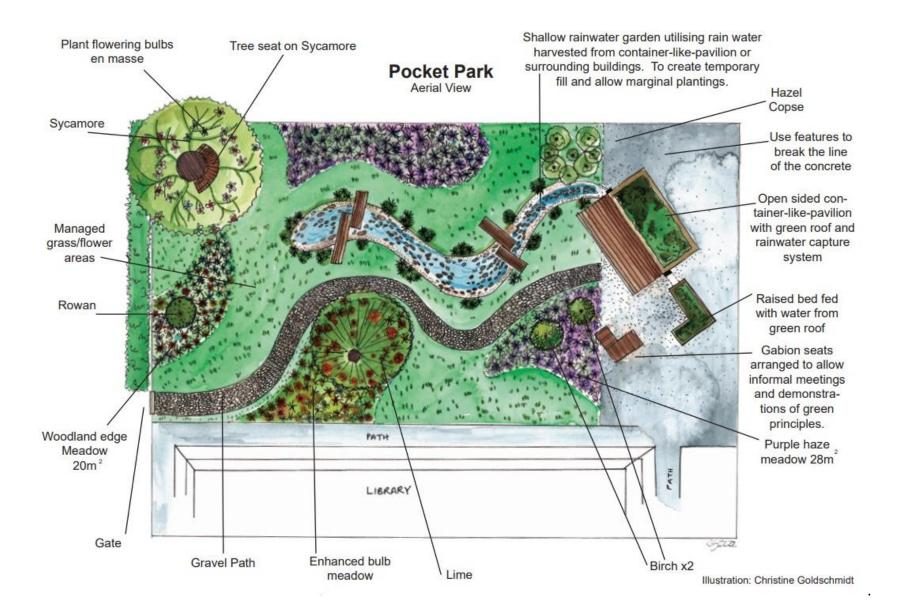
A large bug hotel was also created utilising reclaimed pallets and offcuts from the development of the site. A full list of plant species planted or recorded on the site has been includes at the end of this document.

#### **Other animals**

Beech hedging has been planted along the boundary to provide cover for nesting birds and habitat mounts have been created to provide homes for small mammals

Page 58





### 7. MARKETING AND COMMUNICATION

The park is featured on the Newark and Sherwood District Council website. A dedicated page is under development and will feature park news, events, booking details and seasonal updates.

The park is mentioned regularly on the Councils Social Media Pages (Facebook and Twitter).

The council's tourism team promote the district's parks, woodlands and nature reserves to visitors through sustained promotional activity including our visitor websites, social media, advertising and printed materials.

The visitor websites include information about specific outdoor attractions including Queen Elizabeth Memorial Gardens and there is also a 'Get Active' section on each visitor website which provides information about walks, cycle routes, horse riding etc in the area. New flags and banners with the 'greening' logo are used at park and community events.

### 8. COMMUNITY INVOLVEMENT

#### **Friends Group**

Each of our parks also has a 'friends' group'. The friends volunteer their time to meet up regularly and help us manage and maintain the park. This may involve providing us with feedback and giving us ideas for improvements, fundraising for new projects, helping with park events, helping to plant trees or simply joining us for walks and wildlife surveys. The friend's groups are free to join and as the name suggests they are very friendly. New friends are always very welcome!

With this new park we worked with individuals who had an existing interest in the site to constitute a new group who meet monthly. As the number of groups using the sites grows we will encourage more people to get involved.



We have developed a new GET INVOLVED logo for the park and it is use on trail way-markers, posters and social media.

We regularly published articles in local village newsletters and publications encouraging people to get involved with our council parks.

In 2023 we will be developing a strategy to increase the number of groups and individuals actively engaged in volunteering in the parks with a quarterly newsletter about volunteering activities.

#### School holiday and family activities

We are currently designing a booking system for free booking of the space by any interested groups. We hope to replicate our two other Green Flag Parks where during the summer and school holidays the park rangers provides Forest School activities. Additional Forest School Leaders training is being organised for park staff in 2023.

Forest school is learning, discovering and having fun in tune with nature and the great outdoors.: <u>http://www.newark-sherwooddc.gov.uk/leisure/parksandgardens/forestschool/</u>

The council's Arts Development Officer is also preparing for the first time at this brand-new park a programme of arts and craft activities on the park. In previous years we have held at other locations has included Halloween storytelling, Easter arts and crafts, circus skills workshops, willow workshops, clay workshops, drawing and sketching days and Christmas crafts.

We will be encouraging through our Social Media and Officers park visitors to take part in citizen science events including the Big Butterfly Count and the RSPB BIG Garden Birdwatch in January. Printed ID and tally sheets will be made available.



#### **Guided nature walks**

The district council has an SLA with Nottinghamshire Wildlife Trust. As part of the agreement, we are able to organise guided bird walks in our council parks. These are free for members of the public to join and are popular with friend's groups and park volunteers. We will work with the Wildlife Trust to assess the suitability of running similar events at this new site.

### 9. MANAGEMENT

Vision

### To create a new great haven at the heart of Newark where both people and wildlife can thrive.

#### Management

The day-to-day management responsibility for Queen Elizabeth Memorial Gardens lies with the District Council's Environmental Services business unit.

#### Staffing

- The main council staff presence is through the Councils In-House Street Scene Team who are based at the Environmental Services Depot on Brunel Drive Industrial Estate Newark
- Other staffing resources at the park are provided by:
  - Park Volunteers
  - Council Community Protection Officers
  - Environmental Programme Officer
  - Environmental Development Manager

• Environmental Services Park Rangers (Based at Vicar Water Country Park and Sconce and Devon Park)

#### **Finances**

#### **Revenue Finance**

The maintenance finance is funded from the Environmental Services Park Budget serviced by the In-House Labour Force.

#### **Capital Finance**

The Council has funded the purchase of the land in 2022 and the Park build from Capital Reserves

#### Section 106 Finance

The district council has in place Supplementary Planning Guidance that allows the council to take commuted payments in lieu of on-site open space provision on new housing developments. At this point in time this has not been used at this Park but may be a source of any future funding required.

#### **External funding opportunities**

The park management team monitor for external funding opportunities and have previously used external funding on the Councils other Green Flag Parks, such as the Green Recovery funding in partnership with the Sherwood Forest Trust has been used for heathland restoration in 2021. We also planted over 4000 new trees in 2022 using Trees for Climate funding from Nottinghamshire County Council.

#### **OPPORTUNITIES**

There are a number of factors that present opportunities for positive developments at Queen Elizabeth Memorial Gardens. These include:

Enhanced events and engagement programme for visitors. The council's new Environmental Development Teams is now working with the park ranger team, the council's health and community team, and external partners to devise an engaging annual events and activities programme.

Objectives arising from the district council's Community Plan. A specific objective is to implement ongoing improvements. This may include improved habitat building, nature recovery projects and improved education facilities

The increasing concern over climate change. The district council declared a climate emergency in 2019 and is committed to taking measures to reduce its carbon footprint. Sites such as Queen Elizabeth Memorial Gardens, with its ability to attract local people thus avoiding car journeys, to allow for tree planting and through the carbon absorbed by its landscape will play a key role in this process

Ongoing measures to improve public health (both physical and mental) and avoid hospital admissions. Moves are underway to allow for social prescribing by local GPs which will result in people increasingly using the park to improve their health. The council is also creating a new Sustainable Transport Strategy and the Environmental Programme Officer will work with council colleagues in the Health and Community Team, Active4Today and Communications teams to promote the opportunities and benefits of walking and cycling for health in the park.

The opportunity to continue to develop the council's 'greening' programme which encourages more recycling by visitors, additional composting on site, tree planting, reducing chemical use in green spaces, replacing petrol tools for battery-powered alternatives, improving wildlife habitats for greater biodiversity and reducing the council's carbon footprint.

#### **Management Aims and Objectives**

This is a brand-new Management Plan for a newly created Open Space.

The key management aims for Queen Elizabeth Memorial Gardens are:

- To enhance this Urban Site as an ecological resource
- To improve the bio diversity of the site
- To encourage all sections of the community to become involved in the site
- To ensure the future viability of the park
- To manage the park in a sustainable manner
- To be an inspiration of a wilding garden to the community

#### **IMPLEMENTATION AND MONITORING**

In order to ensure that this Management Plan is a valid and relevant document it is vital that it is used as a day-to-day manual for the management and maintenance of Queen Elizabeth Memorial Gardens and is not merely allowed to gather dust on a manager's shelf.

The Management Plan, or a condensed version of it, should be issued to all staff working within the park, to all managers having control over the park and to all groups and individuals having an interest in the site.

A non-exhaustive list would include the following:

Newark and Sherwood District Council

- Environmental Services day-to-day site management (Development Manager, Environmental Programme Officer, Street Scene Manager)
- o Park Ranger
- Community, Heath and Engagement Team
- Planning Policy team for reference
- Planning Conservation officer for reference

Other Organisations and Individuals

- o Nottinghamshire County Council County Ecologist
- Nottinghamshire Wildlife Trust
- Environment Agency
- o Mansfield District Council

#### Monitoring

Regular Management Reviews should ensure that the aims and objectives of the management plan are being properly addressed and implemented. These should take place at no less than quarterly intervals and key staff present should include the Environmental Development Manager and the Street Scene Manager. Such meetings should be properly minuted and action notes should be produced, and all actions promptly implemented.

The Friends of Queen Elizabeth Memorial Gardens group hold regular meetings and a member of the Environmental Services Street Scene Manger attends. Any recommendations, complaints or criticisms made by the friends are properly and promptly addressed.

An annual review of the progress made in implementing the aims and objectives of the management plan should be produced and presented to the district council's cabinet. Such an annual report should also be made circulated to all interested parties and copies made available to members of the public.

At an appropriate time during the life of this management plan work should start on updating and rewriting it for a further 5 -year period.

#### **Action Plan**

This action plan has been developed to help all parties involved in the park understand the key developments which have been planned for the next five years. It will be reviewed at least annually to ensure targets are being met.

Conduct Park SurveyWelcoming PlaceConduct signage review across all main parks </th <th>Activity</th> <th>2023</th> <th>2024</th> <th>2025</th> <th>2026</th> <th>2027</th> <th>2028</th>	Activity	2023	2024	2025	2026	2027	2028
A Welcoming Place         Conduct signage review across all main parks       Image: Conduct signage review across are signage review across and park across are signage review across areview across are signage review across are sign							
Healthy, Safe & SecureWorkplace Safety training auditImage: Image:	•	ming Plac	e	I	1	I	
Workplace Safety training auditImage: Construct of the set of t	Conduct signage review across all main parks						
Workplace Safety training auditImage: Construct of the set of t							
Review of Risk Assessments       Image: Comparking management and replacement of car parking meters       Image: Comparking management and replacement of car parking meters       Image: Comparking management and replacement of car parking meters       Image: Comparking management and replacement of car parking meters       Image: Comparking management and replacement of car parking meters       Image: Comparking meters       Ima	Healthy, S	afe & Sec	ure				
Review of parking management and replacement of car parking metersImage: second secon	Workplace Safety training audit						
of car parking metersImage: second secon	Review of Risk Assessments						
Conduct 3 yearly tree survey and undertake identified safety worksImage: Solution of the set							
Introduce spot checks on park cleanlinessImage: Constraint of the constraint	Conduct 3 yearly tree survey and undertake						
Introduce spot checks on park cleanlinessImage: Constraint of the constraint							
Environmental ManagementGreen Waste Management - examine options for increased on-site composting			ean				
Green Waste Management - examine options for increased on-site composting       Image: Compo							
Green Waste Management - examine options for increased on-site composting       Image: Compo	Environment	al Manag	ement				
increased on-site compostingImage: search of recycling infrastructure following changes to national strategy and council servicesImage: search of recycling infrastructure following changes to national strategy and council servicesImage: search of recycling infrastructure following changes to national strategy and council servicesImage: search of recycling infrastructure following changes to national strategy and council servicesImage: search of recycling infrastructure following changes to national strategy and council servicesImage: search of recycling infrastructure following changes to national strategy and council servicesImage: search of recycling infrastructure following changes to national strategy and endoted to maintain and enhance target hardening work across the District, conducting additional works where required as the effectiveness of the new measures is assessedImage: search of recycling infrastructure search of recycling around 0.7 ha (1.7 acres) of close- cut grassland into wildflower meadow.Image: search of recycling around 0.7 ha (1.7 acres) of close- cut grassland into wildflower meadow.Image: search of recycling around 0.7 ha (1.7 acres) of close- cut grassland into wildflower meadow.Image: search of recycling around 0.7 ha (1.7 acres) of close- cut grassland into wildflower meadow.Image: search of recycling around 0.7 ha (1.7 acres) of close- cut grassland into wildflower meadow.Image: search of recycling around 0.7 ha (1.7 acres) of close- cut grassland into wildflower meadow.Image: search of recycling around 0.7 ha (1.7 acres) of close- cut grassland into wildflower meadow.Image: search of recycling around 0.7 ha (1.7 acres) of close- cut grassland into wildflower meadow.Image: search of recycling around 0.7 ha (1.7 acres) of close- cut grassland into							
Re-assessment of recycling infrastructure following changes to national strategy and council servicesImage: Strategy and counci	- · ·						
changes to national strategy and council servicesImage: Continue to maintain and enhance target hardening work across the District, conducting additional works where required as the effectiveness of the new measures is assessedImage: Continue to maintain and enhance target hardening work across the District, conducting additional works where required as the effectiveness of the new measures is assessedImage: Continue to maintain and enhance target hardening work across the District, conducting additional works where required as the effectiveness of the new measures is assessedImage: Continue target mater contryImage: Content targetImage:							
Increased use of battery technologyImage: Construct of the presentation of the pr							
hardening work across the District, conducting additional works where required as the effectiveness of the new measures is assessedisisisisMarkBiodiversity, LanceIII <t< td=""><td></td><td></td><td></td><td></td><td></td><td></td><td></td></t<>							
additional works where required as the effectiveness of the new measures is assessedImage: Constant of the new measures is assessed <thimage: constant="" mea<="" new="" of="" td="" the=""><td>To continue to maintain and enhance target</td><td></td><td></td><td></td><td></td><td></td><td></td></thimage:>	To continue to maintain and enhance target						
effectiveness of the new measures is assessedImage: Constraint of the new and sherwood Tree strategy we will conduct targeted tree planting on our own land and annual free tree giveaway.Image: Constraint of the new give and heathland plan to <thimage: constraint="" o<="" td=""><td>hardening work across the District, conducting</td><td></td><td></td><td></td><td></td><td></td><td></td></thimage:>	hardening work across the District, conducting						
Biodiversity, Landscape and HeritageImage: Create a new wildlife area at Vicar water Country Park converting around 0.7 ha (1.7 acres) of close- cut grassland into wildflower meadow.Image: Create a new wildlife area at Vicar water Country Park converting around 0.7 ha (1.7 acres) of close- cut grassland into wildflower meadow.Image: Create a new wildlife area at Vicar water Country Park converting around 0.7 ha (1.7 acres) of close- cut grassland into wildflower meadow.Image: Create a new wildflower meadow.<	additional works where required as the						
Create a new wildlife area at Vicar water Country Park converting around 0.7 ha (1.7 acres) of close- cut grassland into wildflower meadow.Develop Tree Strategy into practical policies and implement safety actions where appropriate across all NSDC landImage: Comparison of the text of tex of text of	effectiveness of the new measures is assessed						
Create a new wildlife area at Vicar water Country Park converting around 0.7 ha (1.7 acres) of close- cut grassland into wildflower meadow.Develop Tree Strategy into practical policies and implement safety actions where appropriate across all NSDC landImage: Comparison of the text of tex of text of							
Park converting around 0.7 ha (1.7 acres) of close- cut grassland into wildflower meadow.Image: Converting around 0.7 ha (1.7 acres) of close- cut grassland into wildflower meadow.Image: Converting around 0.7 ha (1.7 acres) of close- cut grassland into wildflower meadow.Image: Converting around 0.7 ha (1.7 acres) of close- cut grassland into wildflower meadow.Image: Converting around 0.7 ha (1.7 acres) of close- cut grassland into wildflower meadow.Image: Converting around 0.7 ha (1.7 acres) of close- cut grassland into wildflower meadow.Image: Converting around 0.7 ha (1.7 acres) of close- cut grassland into wildflower meadow.Image: Converting around 0.7 ha (1.7 acres) of close- cut grassland into wildflower meadow.Image: Converting around 0.7 ha (1.7 acres) of close- cut grassland into wildflower meadow.Image: Converting around 0.7 ha (1.7 acres) of close- cut grassland into wildflower meadow.Image: Converting around 0.7 ha (1.7 acres) of close- cut grassland into wildflower meadow.Image: Converting around 0.7 ha (1.7 acres) of close- cut grassland into wildflower meadow.Image: Converting around 0.7 ha (1.7 acres) of close- cut grassland 0.7 ha	Biodiversity, Lanc	lscape an	d Heritag	e		-	1
cut grassland into wildflower meadow.Image: Construction of the sector of t							
Develop Tree Strategy into practical policies and implement safety actions where appropriate across all NSDC landImage: Constant of the second s							
implement safety actions where appropriate across all NSDC landImplement safety actions where appropriate across actions where appropriate across all NSDC landImplement safety actions where appropriate across all NSDC landImplement safety actions where appropriate actions where appropriate across all NSDC landImplement safety actions where appropriate actions wh							
across all NSDC landImage: Construction of the sector of the							
In line with the Newark and Sherwood Tree Strategy we will conduct targeted tree planting on our own land and annual free tree giveaway. Increase wildlife shelters for Hedgehogs and birds Develop a new gorse and heathland plan to							
Strategy we will conduct targeted tree planting on our own land and annual free tree giveaway.Increase wildlife shelters for Hedgehogs and birdsImage: Strategy we will conduct targeted tree planting on we we w							
our own land and annual free tree giveaway.Increase wildlife shelters for Hedgehogs and birdsImage: Comparison of the shelters for Hedgehogs and birdsDevelop a new gorse and heathland plan toImage: Comparison of the shelters for Hedgehogs and birdsImage: Comparison of the shelters for Hedgehogs and birds							
Increase wildlife shelters for Hedgehogs and birdsImage: Comparison of the shelters for Hedgehogs and birdsImage: Comparison of the shelters for Hedgehogs and birdsDevelop a new gorse and heathland plan toImage: Comparison of the shelters for Hedgehogs and birdsImage: Comparison of the shelters for Hedgehogs and birds							
Develop a new gorse and heathland plan to							
	C						
	improve heath land areas						

Activity	2023	2024	2025	2026	2027	2028
Work with Notts Wildlife Trust and Other Partners						
to develop the Vicardale paddock area as a new						
wetland habitat with opportunities for educational						
facilities						
Community	Involven	nent	I		I	
Develop a strategy to increase the number of						
groups and individuals actively engaged in						
volunteering in the parks To develop a quarterly						
newsletter about volunteering activities.						
Marketing and	Commun	ications				
Examine options for new booking system with						
payment options for forest schools and park						
events						
Create new online booking system for use of						
gardens equipment						
Mana	gement					
Retain four green flag parks and continue to bring						
areas under positive management including the						
Queen Elizabeth Memorial Gardens						
Review Park Management plan annually to update						
objectives						

Annual Business Plan Objective

# **10. Appendix: Species List**

#### Trees

Trees have an annual inspection. Trees within parks are subject to inspection by suitably qualified and experienced Arboriculturists, this is in order to identify and remedy any unacceptable risks to people using the site.

A full hazard risk survey carried out by an independent surveyor every 3 Years. Hazard Tree Survey –Undertake full Visual Tree Assessment (VTA) of all trees larger than 75mm diameter within proximity to targets, Buildings, Fences, Highways and Public footpaths Identify 'gross defects' and 'remedial defects' only. Comments will be recorded to those trees requiring remedial action at the time of survey. The site survey will take into account vegetation located within the boundaries of the site. Trees will be tagged and recorded, within tree tables associated to site. Summarising report providing full tree schedule to trees identified for remedial works and associated tree surgery schedule. Advise on identified risks and proposed re-inspection timetable to manage liabilities. Tags applied with galvanised nails. The Trees are inspected after stormy weather.

Tree pruning is only carried out where necessary for risk management purposes or where formative pruning is necessary; this approach allows the Park to retain a natural landscape with well-formed specimens. Where there is a particular characteristic by way of species composition, size or natural distribution the Council seeks to maintain this through selecting appropriate replacement and new trees. Newark and Sherwood District Council encourages the Friends of Group to consider the tree population within parks and to communicate with the parks and open spaces team in order to make improvements and ensure that there is

continuity in the way that the trees are managed.

Queen Elizabeth Memorial Gardens contains a number of trees, all providing a valuable habitat for wildlife.

During 2022 the Council has another ambitious target to plant 10000 new trees in Parks and Open Spaces

#### **Tree and Shrub Species**

#### TREES

#### Newly Planted in 2022

1 x Sorbus Vilmorinii	1 x White Cherry Tai Haku
1 x Double Pink	2 x Ilex Golden King

#### **Established Trees within the Park**

1 x Veteran Sycamore	3 x Mature Limes

5 x Hazel Trees	2 x Purple Hazel Trees

#### SHRUBS

4 x Viburnum opulus Gulder Rose	3 x Buddleia - blue
2 x Sambucus 'Black Lace	3 x Mahonia Winter Sun
3 x Ribes sanguineum	6 x Symphoricarpos Hancho
3 x Olearii haastii	6 x Cornus 'Midwinter Fire'

#### HEDGING

25 linear metres of native hedging planting double 5 per metre

25 linear Copper Beech at 1m min. 5 per metre

#### PLANTS

5 x Geranium Johnsons Blue	5 x Geranium Wargreaves Pink
4 x Japanese Anemone White	4 x Japanese Anemone Pink
12 x Foxgloves – Mixed	1 x Phlomis fruticose
24 x Primrose – native yellow	1 x Echinops ritro
6x Iris siberica – White	6 x Iris siberica – Blue/Purple
6 x Acorus ogon	6 x Nepeta Six Hills Giant
7 x Polystichium herenhausen	6 x Carex elata aurea
4 x Persicaria Darjeeling Red	

#### BULBS

250 x native bluebells	250 x Snowdrops
250 x Winter Aconites	250 x Wood Anemones
100 x Wild Daffodils	100 x Lily of the Valley
100 x Spring Snowflake	

#### **Grass Maintenance**

Grass surfaces within the park are a broad mixture of amenity and various species rich planted meadow areas

The height of the amenity grass along the maintenance strip is kept between 30 and

80mm between March 1st and November 31st. We observe plant life's annual no mow may scheme. In observing these smaller plants like clover, daisies, dandelions, selfheal and clover will get a chance to flower and give pollinators a head-start which will add to our managed meadow areas.

Specific areas of are managed as Meadows. We have various areas from English Meadow/Purple Haze and Yellow Pollinator Meadow areas. These are cut and collected twice per annum but not all at once, over a period of a couple of weeks to allow for seed spread. The arisings are left before being collected. Such areas help support beneficial insects and small mammals, as well as protect features such as hedges and ponds.

We have planted up these Areas using a mixture of seed and pre grown turf from a farm within the District, it was grown 14 Miles away from where it is now planted.

FLORA POLLINATOR		
Birdsfoot trefoil	Black knapweed	
Black medick	Bladder campion	
Bulbous buttercup	Common toadflax	
Corn chamomile	Cornflower	
Cowslip	Devils bit scabious	
Field poppy	Field scabious	
Greater burnet	Kidney vetch	
Lady's bedstraw	Musk mallow	
Night flowering catchfly	Oxeye daisy	
Rough hawkbit	Salad burnet	
Selfheal	Small scabious	
Vipers bugloss	Wild carrot	
Wild clary	Wild mignonette	
Yarrow		

The Park is planted with 5 Distinct Meadow Areas

PATCHWORK QUILT		
Carthusian Pink	Dianthus carthusianorum	
Festuca longifolia	Maltese cross	
Lychnis chalcedonica	Vipers bugloss	
Echium vulgare		

PURPLE HAZE		
Fairy Bellflower	Campanula persicifolia	
Michaelmas Daisy	Aster amellus	
Purple Loosestrife	Lythrum salicaria	
Self-Heal	Prunella vulgaris	

#### ENGLISH NATIVE MEADOW

Mixed grasses existing to the park including Daisy - Dandelion - Cow Parsley – Alkanet -Bulbous buttercup - Wood sorrel – Chickweed – Celadine - Field Thistle Sow Thistle – Nettle - Cinqfoil - Crocus.

#### Supplemented with

Foxgloves	Lunaria	
Arum maculatum	Solomon's seal	
Wood anemones	Primroses	
Snowdrops	British Bluebells	
Native Tulips	Herb Robert	
Native Meadow geranium	Blue harebell	
Achillea Millflora	Field Scabious	
Red campion	Vipers bugloss	
Wild chicory	Field poppy	
Corn marigold	Ox eye daisy	
Cornflower	Self heal	

Lady's bed straw	Meadowsweet
Violets	Sage
Snakes head fritillary	Wood sage
Teasel	Wild carrot
Pulmonaira	Musk marrow
Red Clover	Cowslip