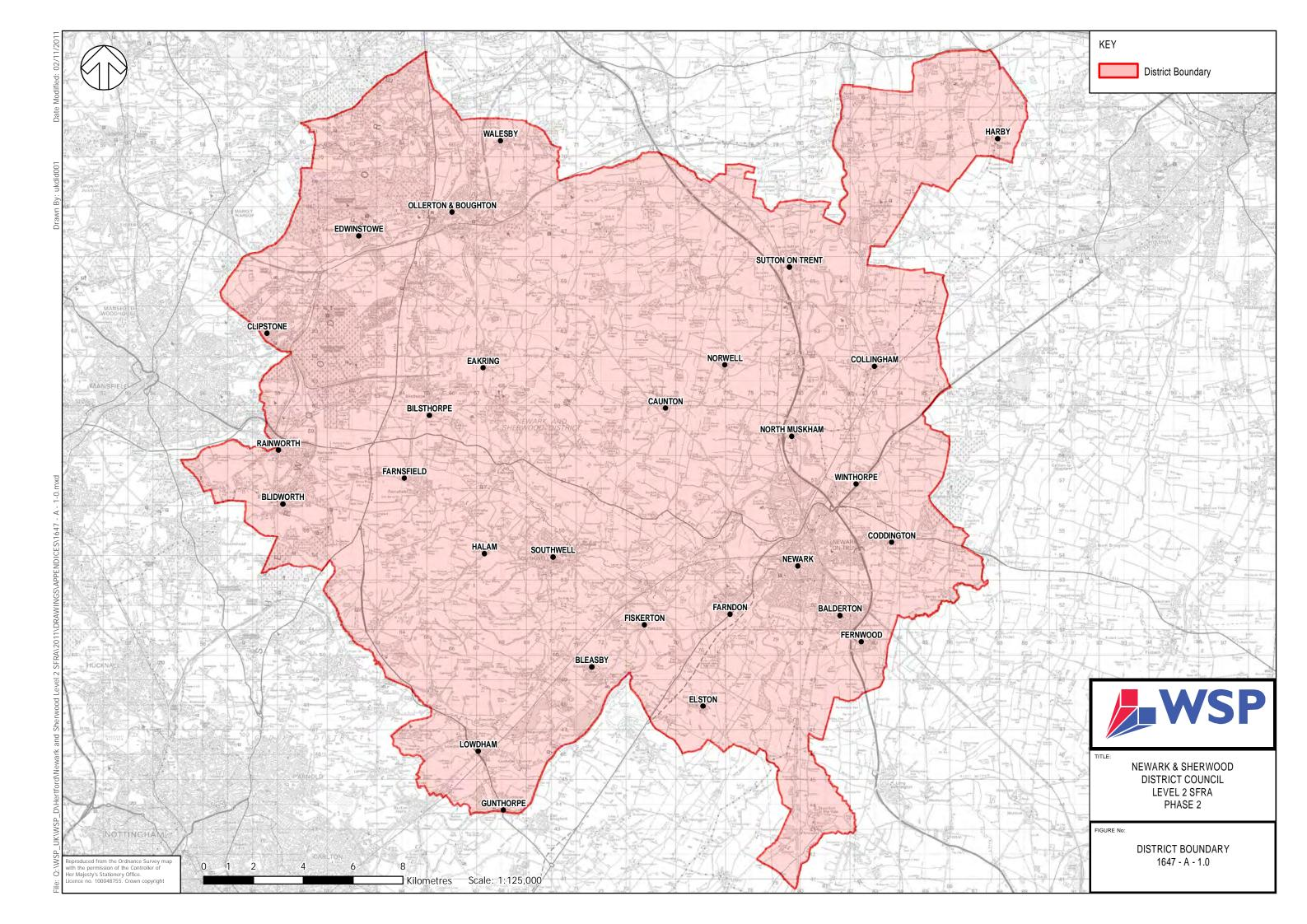
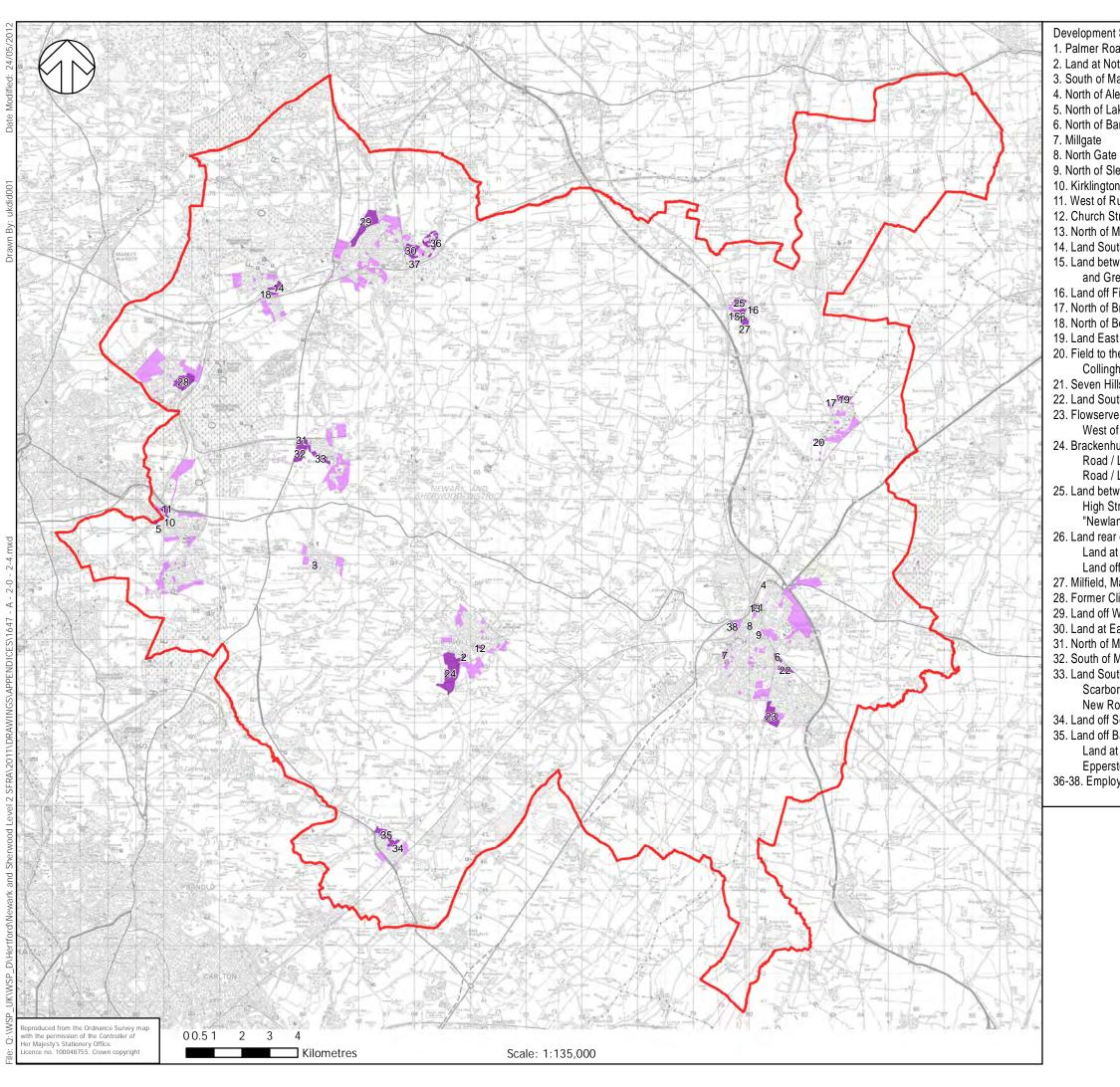
Appendix A District Boundary Plan, Development Sites Locations Plans





- 1. Palmer Road
- 2. Land at Nottingham Road
- 3. South of Mansfield Road
- 4. North of Alexander Avenue
- 5. North of Lake View School
- 6. North of Barnby Road

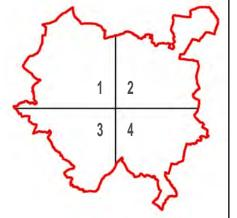
- 9. North of Sleaford Road
- 10. Kirklington Road
- 11. West of Rufford Colliery
- 12. Church Street
- 13. North of Maltkin Lane
- 14. Land South of Lansbury Road
- 15. Land between Barrel Hill Road and Great North Road
- 16. Land off First Holme Lane
- 17. North of Brooklands Close
- 18. North of Boy Lane
- 19. Land East of A1133 / East of Rio Drive
- 20. Field to the South of South End, Collingham / West of Cottage Lane
- 21. Seven Hills / Quibells Lane
- 22. Land South of Barnby Road
- 23. Flowserve, Hawton Lane / West of Lowfield Lane
- 24. Brackenhurst Campus, Nottingham Road / Land off Halloughton Road / Land south of Westhorpe
- 25. Land between Bulham Lane and High Street / Land to rear of "Newlands", Bulham Lane
- 26. Land rear of Holme View / Land at Hemplands Land / Land off Great North Road
- 27. Milfield, Main Street
- 28. Former Clipstone Colliery
- 29. Land off Whinney Lane
- 30. Land at East of Harrow Lane
- 31. North of Mickledale Lane
- 32. South of Mickledale Lane
- 33. Land South of Bilsthorpe / Land off Scarborough Road / West of New Road
- 34. Land off Southwell Road
- 35. Land off Barkey Ridge / Ridge Hill / Land at Barker Hill / North of Epperstone Road
- 36-38. Employment Sites 1 to 3

KEY

- **District Boundary**
- All Sites Assessed Development Sites

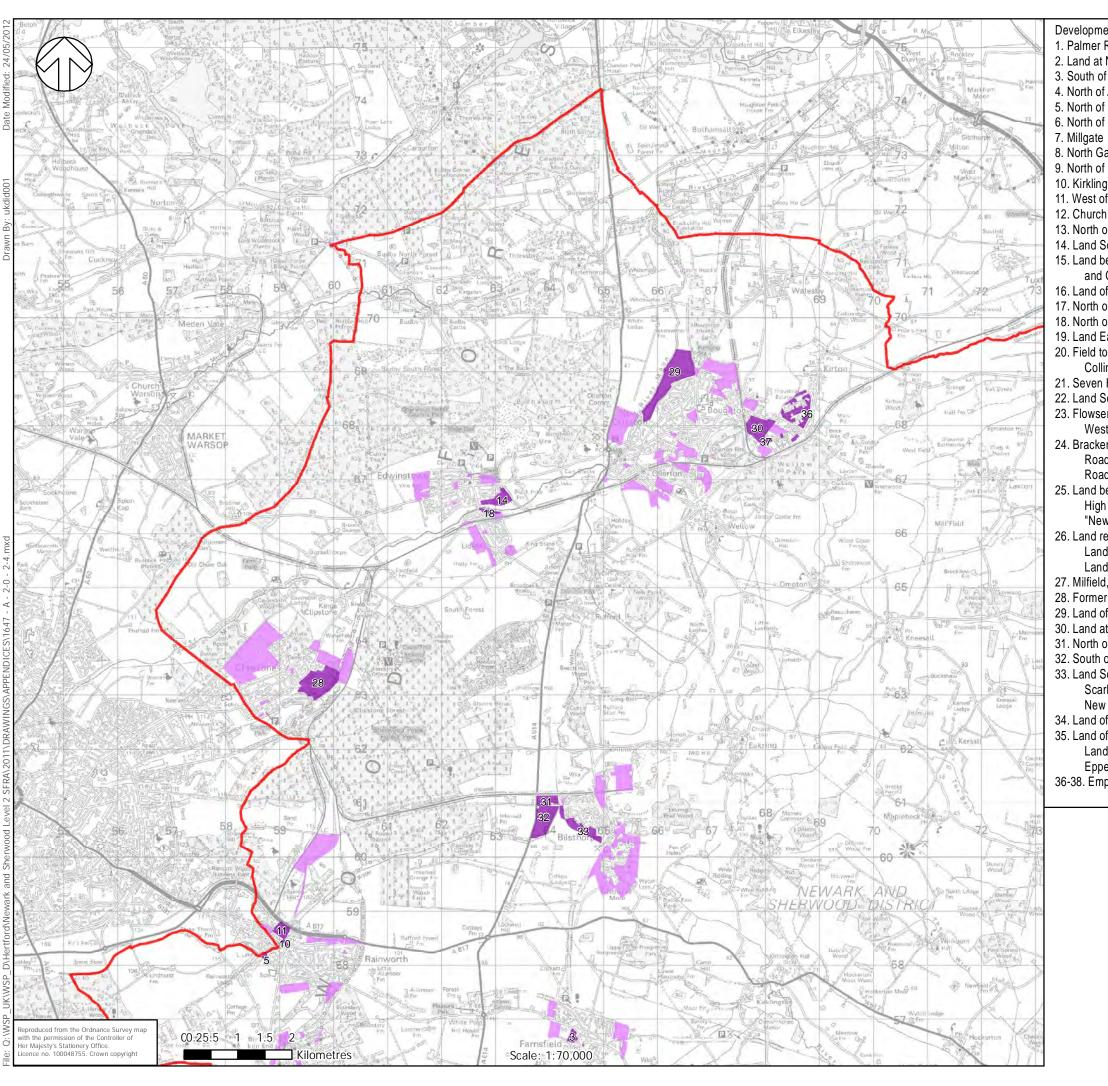
NOTES:

- 1. The full sites list has been taken from the Allocations and Development Management Options Report produced by Newark and Sherwood District Council.
- 2. The Assessed Development Sites are those taken from the full site list which have been assessed as at risk from flooding. These sites have been further assessed in the site specific assessments in Appendix G of this report.
- 3. The development site numbers relate to page numbers in the Appendix G site specific sheets.





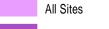
NEWARK AND SHERWOOD DISTRICT COUNCIL LEVEL 2 SFRA PHASE 2



- 1. Palmer Road
- 2. Land at Nottingham Road
- 3. South of Mansfield Road
- 4. North of Alexander Avenue
- 5. North of Lake View School
- 6. North of Barnby Road
- 8. North Gate
- 9. North of Sleaford Road
- 10. Kirklington Road
- 11. West of Rufford Colliery
- 12. Church Street
- 13. North of Maltkin Lane
- 14. Land South of Lansbury Road
- 15. Land between Barrel Hill Road and Great North Road
- 16. Land off First Holme Lane
- 17. North of Brooklands Close
- 18. North of Boy Lane
- 19. Land East of A1133 / East of Rio Drive
- 20. Field to the South of South End, Collingham / West of Cottage Lane
- 21. Seven Hills / Quibells Lane
- 22. Land South of Barnby Road
- 23. Flowserve, Hawton Lane / West of Lowfield Lane
- 24. Brackenhurst Campus, Nottingham Road / Land off Halloughton Road / Land south of Westhorpe
- 25. Land between Bulham Lane and High Street / Land to rear of "Newlands", Bulham Lane
- 26. Land rear of Holme View / Land at Hemplands Land / Land off Great North Road
- 27. Milfield, Main Street
- 28. Former Clipstone Colliery
- 29. Land off Whinney Lane
- 30. Land at East of Harrow Lane
- 31. North of Mickledale Lane
- 32. South of Mickledale Lane
- 33. Land South of Bilsthorpe / Land off Scarborough Road / West of New Road
- 34. Land off Southwell Road
- 35. Land off Barkey Ridge / Ridge Hill / Land at Barker Hill / North of Epperstone Road
- 36-38. Employment Sites 1 to 3

KEY

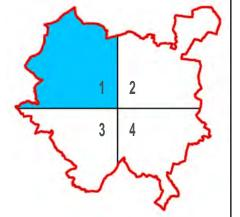
District Boundary



Assessed Development Sites

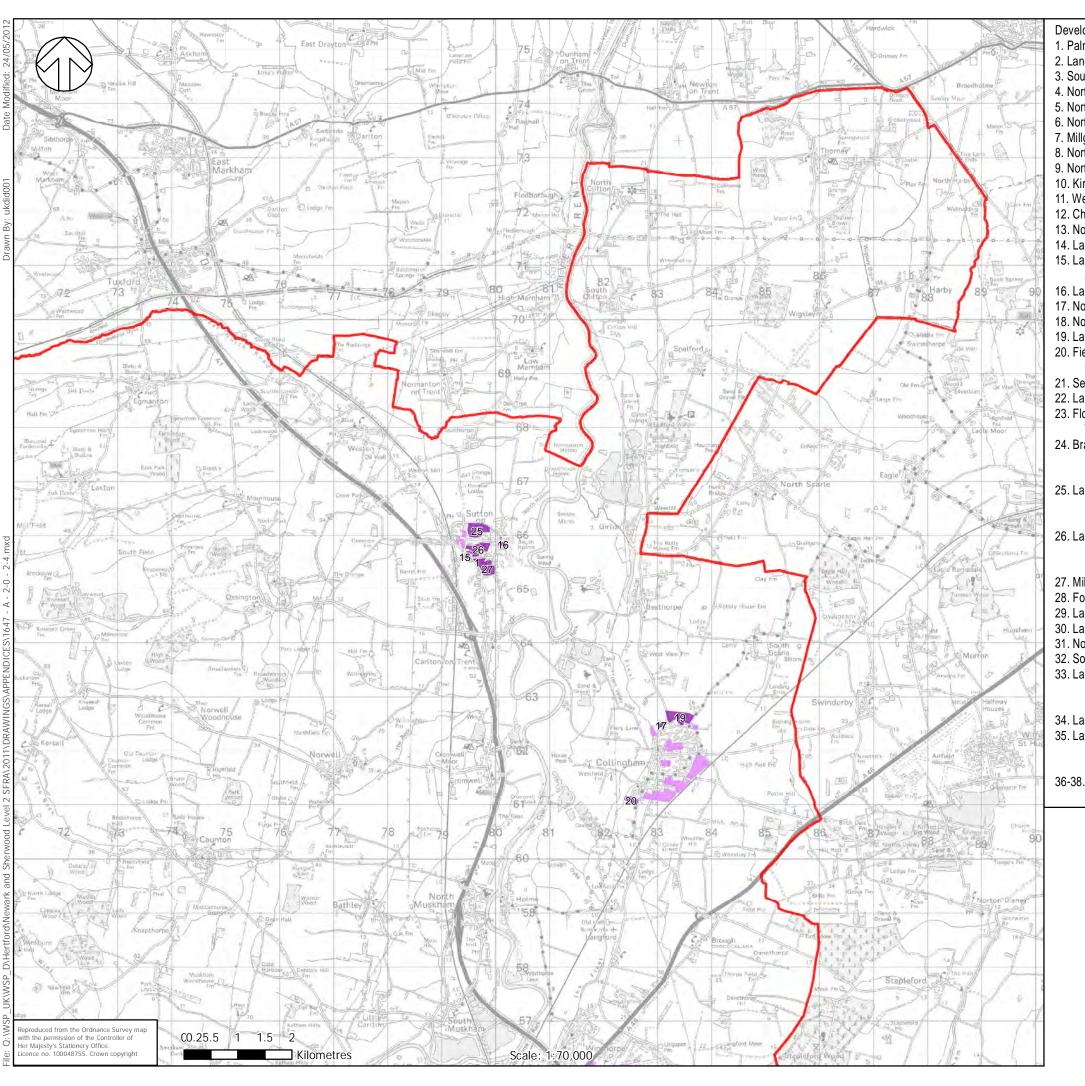
NOTES:

- 1. The full sites list has been taken from the Allocations and Development Management Options Report produced by Newark and Sherwood District Council.
- 2. The Assessed Development Sites are those taken from the full site list which have been assessed as at risk from flooding. These sites have been further assessed in the site specific assessments in Appendix G of this report.
- 3. The development site numbers relate to page numbers in the Appendix G site specific sheets.





NEWARK AND SHERWOOD DISTRICT COUNCIL LEVEL 2 SFRA PHASE 2



- 1. Palmer Road
- 2. Land at Nottingham Road
- 3. South of Mansfield Road
- 4. North of Alexander Avenue
- 5. North of Lake View School
- 6. North of Barnby Road
- 7. Millgate
- 8. North Gate
- 9. North of Sleaford Road
- 10. Kirklington Road
- 11. West of Rufford Colliery
- 12. Church Street
- 13. North of Maltkin Lane
- 14. Land South of Lansbury Road
- 15. Land between Barrel Hill Road and Great North Road
- 16. Land off First Holme Lane
- 17. North of Brooklands Close
- 18. North of Boy Lane
- 19. Land East of A1133 / East of Rio Drive
- 20. Field to the South of South End, Collingham / West of Cottage Lane
- 21. Seven Hills / Quibells Lane
- 22. Land South of Barnby Road
- 23. Flowserve, Hawton Lane / West of Lowfield Lane
- 24. Brackenhurst Campus, Nottingham Road / Land off Halloughton Road / Land south of Westhorpe
- 25. Land between Bulham Lane and High Street / Land to rear of "Newlands", Bulham Lane
- 26. Land rear of Holme View / Land at Hemplands Land / Land off Great North Road
- 27. Milfield, Main Street
- 28. Former Clipstone Colliery
- 29. Land off Whinney Lane
- 30. Land at East of Harrow Lane
- 31. North of Mickledale Lane
- 32. South of Mickledale Lane
- 33. Land South of Bilsthorpe / Land off Scarborough Road / West of New Road
- 34. Land off Southwell Road
- 35. Land off Barkey Ridge / Ridge Hill / Land at Barker Hill / North of Epperstone Road
- 36-38. Employment Sites 1 to 3

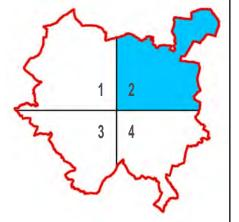
KEY

District Boundary



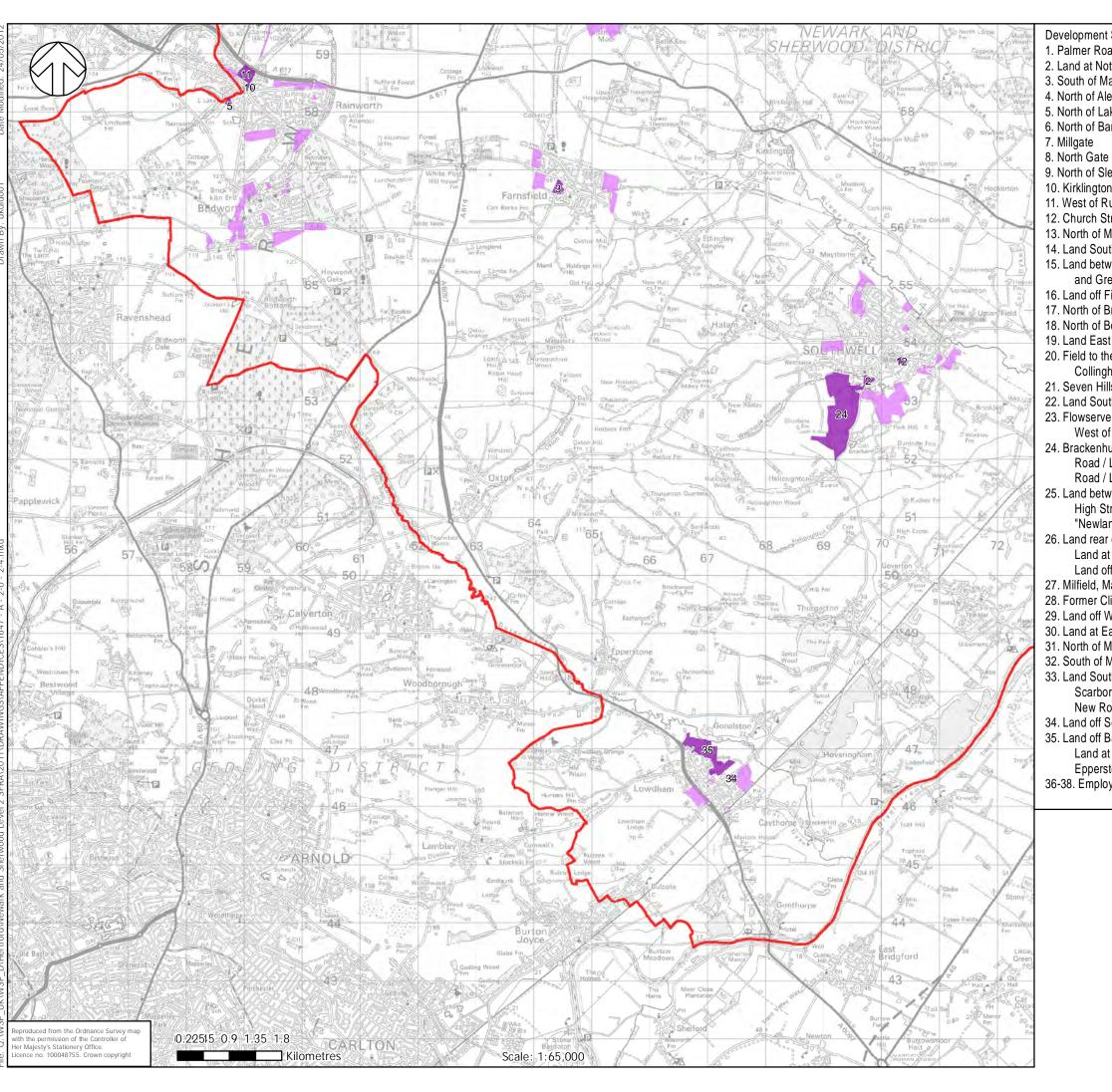
NOTES:

- 1. The full sites list has been taken from the Allocations and Development Management Options Report produced by Newark and Sherwood District Council.
- 2. The Assessed Development Sites are those taken from the full site list which have been assessed as at risk from flooding. These sites have been further assessed in the site specific assessments in Appendix G of this report.
- 3. The development site numbers relate to page numbers in the Appendix G site specific sheets.





NEWARK AND SHERWOOD DISTRICT COUNCIL LEVEL 2 SFRA PHASE 2



- 1. Palmer Road
- 2. Land at Nottingham Road
- 3. South of Mansfield Road
- 4. North of Alexander Avenue
- 5. North of Lake View School
- 6. North of Barnby Road

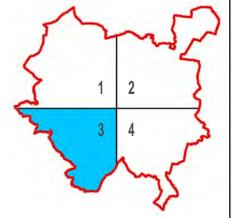
- 9. North of Sleaford Road
- 10. Kirklington Road
- 11. West of Rufford Colliery
- 12. Church Street
- 13. North of Maltkin Lane
- 14. Land South of Lansbury Road
- 15. Land between Barrel Hill Road and Great North Road
- 16. Land off First Holme Lane
- 17. North of Brooklands Close
- 18. North of Boy Lane
- 19. Land East of A1133 / East of Rio Drive
- 20. Field to the South of South End, Collingham / West of Cottage Lane
- 21. Seven Hills / Quibells Lane
- 22. Land South of Barnby Road
- 23. Flowserve, Hawton Lane / West of Lowfield Lane
- 24. Brackenhurst Campus, Nottingham Road / Land off Halloughton Road / Land south of Westhorpe
- 25. Land between Bulham Lane and High Street / Land to rear of "Newlands", Bulham Lane
- 26. Land rear of Holme View / Land at Hemplands Land / Land off Great North Road
- 27. Milfield, Main Street
- 28. Former Clipstone Colliery
- 29. Land off Whinney Lane
- 30. Land at East of Harrow Lane
- 31. North of Mickledale Lane
- 32. South of Mickledale Lane
- 33. Land South of Bilsthorpe / Land off Scarborough Road / West of New Road
- 34. Land off Southwell Road
- 35. Land off Barkey Ridge / Ridge Hill / Land at Barker Hill / North of Epperstone Road
- 36-38. Employment Sites 1 to 3

KEY

- **District Boundary**
- All Sites Assessed Development Sites

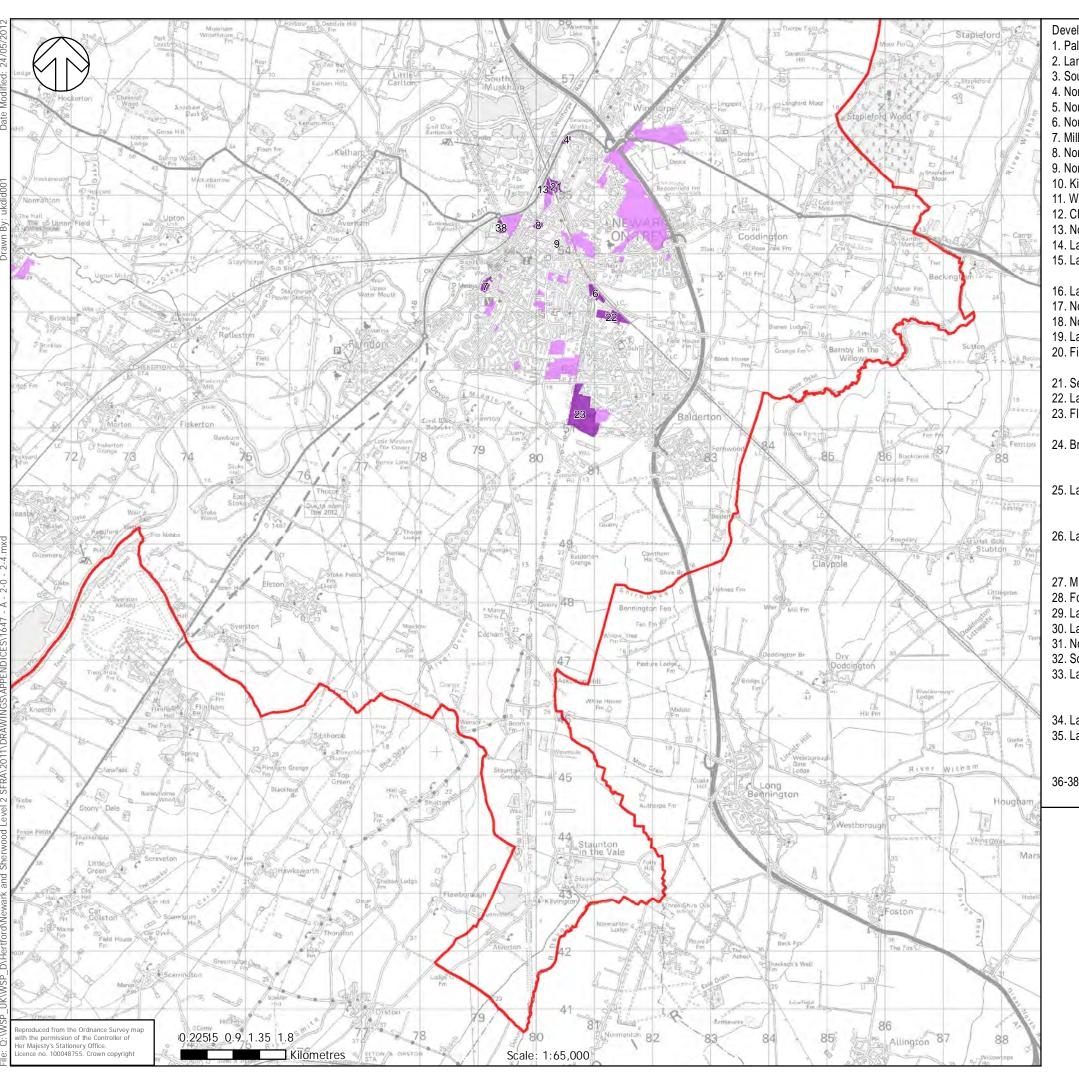
NOTES:

- 1. The full sites list has been taken from the Allocations and Development Management Options Report produced by Newark and Sherwood District Council.
- 2. The Assessed Development Sites are those taken from the full site list which have been assessed as at risk from flooding. These sites have been further assessed in the site specific assessments in Appendix G of this report.
- 3. The development site numbers relate to page numbers in the Appendix G site specific sheets.





NEWARK AND SHERWOOD DISTRICT COUNCIL LEVEL 2 SFRA PHASE 2



- 1. Palmer Road
- 2. Land at Nottingham Road
- 3. South of Mansfield Road
- 4. North of Alexander Avenue
- 5. North of Lake View School
- 6. North of Barnby Road
- 7. Millgate
- 8. North Gate
- 9. North of Sleaford Road
- 10. Kirklington Road
- 11. West of Rufford Colliery
- 12. Church Street
- 13. North of Maltkin Lane
- 14. Land South of Lansbury Road
- 15. Land between Barrel Hill Road and Great North Road
- 16. Land off First Holme Lane
- 17. North of Brooklands Close
- 18. North of Boy Lane
- 19. Land East of A1133 / East of Rio Drive
- 20. Field to the South of South End, Collingham / West of Cottage Lane
- 21. Seven Hills / Quibells Lane
- 22. Land South of Barnby Road
- 23. Flowserve, Hawton Lane / West of Lowfield Lane
- 24. Brackenhurst Campus, Nottingham Road / Land off Halloughton Road / Land south of Westhorpe
- 25. Land between Bulham Lane and High Street / Land to rear of "Newlands", Bulham Lane
- 26. Land rear of Holme View / Land at Hemplands Land / Land off Great North Road
- 27. Milfield, Main Street
- 28. Former Clipstone Colliery
- 29. Land off Whinney Lane
- 30. Land at East of Harrow Lane
- 31. North of Mickledale Lane
- 32. South of Mickledale Lane
- 33. Land South of Bilsthorpe / Land off Scarborough Road / West of New Road
- 34. Land off Southwell Road
- 35. Land off Barkey Ridge / Ridge Hill / Land at Barker Hill / North of Epperstone Road
- 36-38. Employment Sites 1 to 3

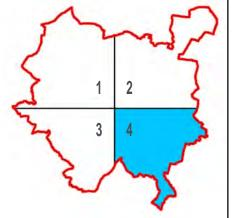
KEY

District Boundary



NOTES:

- 1. The full sites list has been taken from the Allocations and Development Management Options Report produced by Newark and Sherwood District Council.
- 2. The Assessed Development Sites are those taken from the full site list which have been assessed as at risk from flooding. These sites have been further assessed in the site specific assessments in Appendix G of this report.
- 3. The development site numbers relate to page numbers in the Appendix G site specific sheets.





NEWARK AND SHERWOOD DISTRICT COUNCIL LEVEL 2 SFRA PHASE 2